THE AGRICULTURAL SYSTEM OF THE ARMENIŞ TOWNSHIP, CARAŞ SEVERIN COUNTY

SIMONA NIȚĂ¹, LUCIAN DUMITRU NIȚĂ¹, CASIANA MIHUȚ¹, ELISABETA KOCIS¹, LILIANA PANAITESCU², MARIUS LUNGU²

¹Banat University Of Agricultural Sciences And Veterinary Medicine "King Mihai I" From Timişoara Calea Aradului Nr. 119 Timişoara, Romania ²Universitatea Ovdius Constanța, Romania suveti_s@yahoo.com

ABSTRACT

The purpose of this paperwork is to present a common agriculture in Armeniş with the land, crop structure and companies in the agriculture of the village, soil types and subtypes of the Armeniş township area, environmental factors that influence these traits, the study of important processes and soils of the area.

The objectives of this study were to present the agricultural system and the improvement of the city and its possibilities. In the context of a perpetue changing agriculture we must always watch the opportunities that appear all the times. EU founds and programs are at ours hand, we just need a good implement of this agricultural programs in field, because otherwise we will loose the money who are so needed in this part of country. As research materials and methods were field observations, discussions with farmers and agricultural engineers from Armeniş township.

The results obtained were identified agro-zootechnical systems with opportunities for improvement.

Key words: Soil, Armeniş, Agriculture, Agricultural Systems, Land Fund

INTRODUCTION

In the context of the national economy, the agriculture represents a branch of great importance, ment to contribute to a large extent to the relaunch of economic growth in our country. it is necessary to operate some fundamental transformations of the agricultural structure, of the technical-material base, within the agricultural explicitation organization, which should ensure the practice of a modern agriculture and its inclusion in the general strategy for the Romanian economy's transition to a market economy. Agriculture is now of great interest all around the world, no matter of the economic development level. Nowadays, the most economically developed countries are also the greatest producers and exporters of agricultural products. As a basic branch of our national economy, agriculture is an esepcially complex and complicated activity field. The complexity of agriculture, as a branch of the material production, of the national economy, is determined by the role of agriculture in economic development and its technical, economical and social particularities, which enable a specific manifestation of the general economic rules with regards to agriculture.

MATERIAL AND METHOD

The study was made based on field research and documentation. For the elaboration of the present paper, we used data obtained from MADR and INSSE. The share of agriculture within Romania's economy decreased constantly since 1990 (the decrease rhythm being

more slowly during the first transition years and more rapid after 1997). Stil, the agriculutre's contribution to the creation of the GDP remains substantial (5.3 % in 2012) as compared to the UE average (1.7%). The regional distribution of agricultural land according to its usage is differentiated in relation to the relief conditions, with the pedoclimatic and crop suitability characteristics. As a whole, only 25% from the land total observe a superior quality and a good and very good productive potential. The agricultural production manifested very diverse specific dynamics, sectorially (vegetal and animal), as well as on a regional level, according to the agri-pedo-climatic suitability condition diversity, but also according to the production factor usage level.

RESULTS

The Armeniş village is a township centre and comprises: 466 buildings, 378 households and 1226 stable inhabitants. The villages included in the township are: Satul Bătrân with: 130 buildings, 108 households and 376 inhabitants; Sub Marginea with: 87 buildings, 61 households and 200 inhabitants, Feneş with: 237 buildings, 203 households and 581 inhabitants and the village Plopu with: 35 buildings (mostly bowers), 5 households and 6 inhabitants.

The potato is largely cultivated and a special attention is given to animal feed, hay, clover and lucerne. Of the fruit trees, apples and plums are predominantly cultivated. We encounter apple breeds such as: the Jonathan, maşancul, botul oii etc. Summer plums are used for the production of "răchie" (plum brandy) but we encounter other breeds as well. Vine cultivation is poorly developed (cultivated only in yards or along the bowers), not facilitated by the climate. A part of the fruit and potato products are used in the household and the rest is sold in the markets in Caransebeş, Timişoara, Lugoj and Reşiţa or are exchanged for other agricultural products which are not cultivated in the area.

The agricultural surface (ha), respectively: plough land, grass land, meadow land, vineyards and orchards 3,143- surface total, in ha of the agricultural area, no matter the land property form.

Another occupation of the Armeniş people is animal breeding: cows, horses, sheep, pigs and fowl. Lately, a decrease in animal number is observed, determined by the very low demand and price of these products.

Aside from these ancestral occupations, another income source are craftmanships like: carpentry, smithery, tailory.

Agricultural surface

Categories	2009 (ha)
Plough land	806
Meadow land	2156
Orchards	375
Grass land	1474.7

Table 1. Land usage categories in the Armenis township 2009

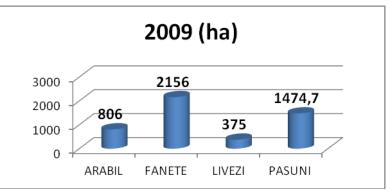


Figure 1. Agricultural surfaces on usage categories 2009

indic 21 o suge cutegories in the ritineniș to withinp 2010	
Categories	2010 (ha)
Plough land	806
Meadow land	2156
Orchards	375
Grass land	1474

 Table 2. Usage categories in the Armeniş township 2010

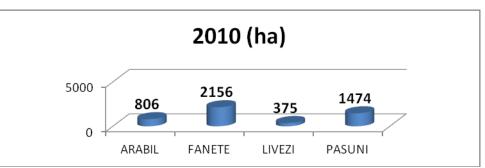


Figure 2. Agricultural surface on usage categories 2010

Table 3. Land usage categories in the Armeniş township 2011

Categories	2011 (ha)
Plough land	806
Meadow land	2156
Orchards	375
Grass land	1474

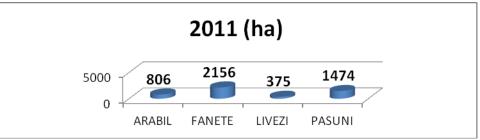


Figure 3. Agricultural surface on usage categories 2011

Categories	2012 (ha)
Plough land	806
Meadow land	2106
Orchards	375
Grass land	1524.7

Table 4. Land usage categories in the Armeniş township 2012

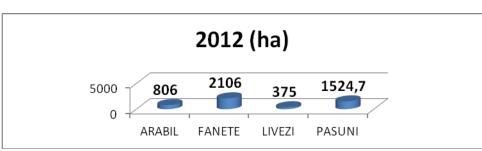


Figure 4. Agricultural surface on usage categories 2012

Table 5.	Crop structure in	the Armeniş village

CROPS:	Surface ha
Potatoes	335
Corn	260
Wheat	12
Fodder	199

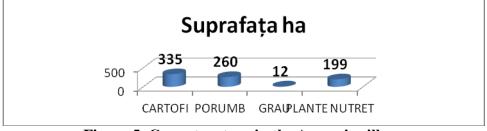


Figure 5. Crop structure in the Armeniş village (Area of potato, corn, wheat and forage plants)

Table 0. Annal nye stock in the Armeniş vinage	
ANIMALS	Number
Cattle	807
Sheep	2813
Horse	325
Swine	1356
Fowl	6569
Bees	458

Table 6. Animal live stock in the Armenis village

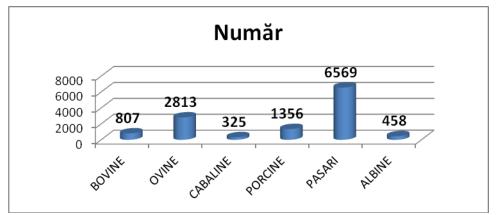


Figure 6. Animal live stock in the Armeniş village (Number of cattle, sheep, horse, pig, fowl, bees)

EQUIPMENT	Number
Tractors	287
Mowing machines	225
Ploughs with 2 bottoms	85
Ploughs with 3 bottoms	150
Ploughs trac. animala	145
Potato planting machines	5
Harvesters	3
Standing threshing machines	3

 Table 7. Agricultural equipment park from the Armeniş village

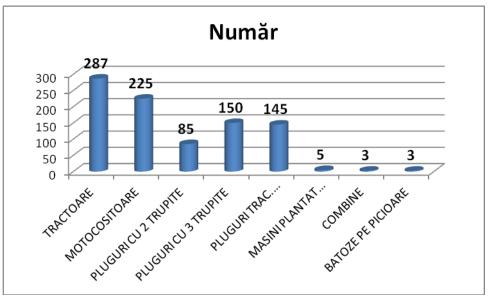


Figure 7. Agricultural equipment park from the Armeniş village (Number of tractors, mowing machines, ploughs 2, plough 3, plough trac. Animala, potato planting machine, harvesters, standing threshing machine)

CONCLUSIONS

As a result we identified an agri-zootechnical agricultural system:

- \checkmark The main products obtained are potatoes and fodder.
- \checkmark The cereal demand is completed through potato exchange or by acquiring it from the market.
- ✓ Animal husbandry is well developed, capitalizing the agricultural potential of the area.
- ✓ Producers are poorly equipped with agricultural machines thus most works are carried out with a poor efficiency.
- ✓ Animal breeds, cattle, sheep, swine and fowl, with variable live stock in individual households completed the local activity range.
- ✓ However, due to difficult application processes for projects in this sector, financing is yet to be expected.
- ✓ The only real possibilities to develop agriculture in this area are to get a good price from selling potatoes and animal and fruit products as well as their derivatives.

REFERENCES

BLAGA, GH., RUSU, I., UDRESCU, S., VASILE, D. (1996): Pedologie [Pedology], Editura Didactică și Pedagogică. R. A., București

MUNTEANU, I. (1994): Solurile României în sistemele de clasificare internațională [Romanian Soils in International Classification Systems], Știința solului nr. 3-4, București NIȚĂ LUCIAN DUMITRU (2007): Pedologie [Pedology], Editura Eurobit, Timișoara

POSEA, GR. (1997): Câmpia de Vest a României (Cămpia Banato-Crișană) [The Romanian Western Lowland (Banat-Crisana Lowland)], Ed.Fundației "România de maine ", București

TEACI, D. (1980): Bonitarea terenurilor agricole (Bonitarea și caracterizarea tehnologică a terenurilor agricole) [Agricultural Land Bonitation (Agricultural Land Bonitation and Technological Characterization)], Ed. Ceres București

*** Sistemul român de clasificare a solurilor [The Romanian Soil Classification System], I.C.P.A. București, 1980,